Intersection Vehicle Traffic Count Data



Major Road: Cedar Hill Rd

Minor Road:Hopesmore Dr SouthMunicipality:District of Saanich

File Name: 1012897 - Cedar Hill Rd and Hopesmore Dr South.xlsx

Location #: TIN000511 **Count ID:** 2022012

Date: October 25, 2022

Day-of-week: Tuesday

Intersection Type: 3-leg
Signalized: Tuesday
Weather: Rain, 10°

Vehicle Classification: Car, Trucks, Pedestrian, Bikes

Time of Day	Start	End	Duration
AM	07:30	09:30	02:00
MD	ı	•	-
PM	14:00	18:00	04:00
Total	07:30	18:00	06:00

Notes

Comments

Tue Oct 25, 2022

Full Length (7:30 AM-9:30 AM, 2 PM-6 PM) All Classes (Motorcycles, Lights, Single-Unit Trucks, Articulated Trucks, Buses, Pedestrians, Bicycles on Road, Bicycles on Crosswalk)

All Movements

ID: 1012897, Location: 48.471678, -123.33486,

Site Code: TIN000511



McElhanney

Provided by: McElhanney Kamloops 710 Laval Crescent, Kamloops, BC, V2C5P3, CA

Leg	Cedar 1	Hill Rd			No access, Side	walk only	Cedar H	Iill Rd				Hopesm	ore Dr			
Direction	Southb				Westbound	J	Northbo					Eastbou				
Time	R	T	U	App Ped*	Арр	Ped*	Т	L	U	App	Ped*	R	L U	Арр	Ped*	Int
2022-10-25 7:30AM	0	130	0	130 0	0	4	47	0	0	47	3	2	1 0	3	1	180
7:45AM	0	167	0	167 0	0	5	76	3	0	79	3	1	0 0	1	0	247
Hourly Total	0	297	0	297 0	0	9	123	3	0	126	6	3	1 0	4	1	427
8:00AM	0	163	0	163 0	0	3	76	1	0	77	2	4	0 0	4	0	244
8:15AM	1	157	0	158 0	0	14	79	1	0	80	5	2	0 0	2	0	240
8:30AM	0	165	0	165 0	0	4	96	3	0	99	1	3	0 0	3	0	267
8:45AM	0	127	0	127 0	0	3	106	1	0	107	3	3	0 0	3	0	
Hourly Total	1	612	0	613 0	0	24	357	6	0	363	11	12	0 0	12	0	988
9:00AM	0	120	0	120 0		4	82	3	0	85	2	3	1 0	4	1	
9:15AM	0	92	0	92 0	0	5	87	4	0	91	0	4	0 0	4	1	187
Hourly Total	0	212	0	212 0	0	9	169	7	0	176	2	7	1 0	8	2	
2:00PM	1	90	0	91 0	0	5	115	1	0	116	2	4	0 0	4	0	
2:15PM	2	98	0	100 0	0	6	107	1	0	108	3	4	0 0	4	0	212
2:30PM	0	99	0	99 1	0	0	126	1	0	127	1	1	0 0	1	0	
2:45PM	2	94	0	96 0		9	134	1	0	135	4	1	1 0	2	0	
Hourly Total	5	381	0	386 1	0	20	482	4	0	486	10	10	1 0	11	0	883
3:00PM	0	122	0	122 1	0	6	163	1	0	164	5	1	1 0	2	1	
3:15PM	1	111	0	112 0		9	142	4	0	146	3	1	0 0	1	0	
3:30PM	0	118	0	118 0		7	147	4	0	151	2	3	0 0	3	0	_
3:45PM	0	95	0	95 0	0	2	146	2	0	148	0	1	0 0	1	1	
Hourly Total	1	446	0	447 1	0	24	598	11	0	609	10	6	1 0	7	2	
4:00PM	0	121	0	121 0		2	135	3	0	138	2	1	0 0	1	0	
4:15PM	0	145	0	145 0		2	148	4	0	152	0	2	1 0	3	0	
4:30PM	1	144	0	145 0		2	155	4	1	160	3	3	0 0	3	0	
4:45PM	1	108	0	109 0		3	155	5	0	160	2	1	0 0	1	0	
Hourly Total	2	518	0	520 0		9	593	16	1	610	7	7	1 0	8	0	
5:00PM	2	105	0	107 0		4	155	3	0	158	1	2	1 0	3	0	
5:15PM	0	107	0	107 0		4	149	6	0	155	1	0	0 0	0	0	
5:30PM	2	89	0	91 0		2	161	2	0	163	1	1	0 0	1	1	
5:45PM	0	77	0	77 0		9	139	1	0	140	9	0	1 0	1	1	
Hourly Total	4	378	0	382 0	0	19	604	12	0	616	12	3	2 0	5	2	1003
Total	13	2844	0	2857 2	0	114	2926	59	1	2986	58	48	7 0	55	7	5898
% Approach		99.5%			-	-	98.0%	2.0%	0%	-	-	87.3%	12.7% 0%	-	-	-
% Total	0.2%	48.2%	0%	48.4% -	0%	-	49.6%	1.0%	0%	50.6%	-	0.8%	0.1% 0%	0.9%	-	-
Motorcycles	0		0	7 -	0	-	4	0	0	4	-	0	0 0	0	-	11
% Motorcycles		0.2%		0.2% -	-	-	0.1%	0%	0%	0.1%	-	0%	0% 0%	0%	-	0.2%
Lights	13		0		0	-	2859	54	1	2914	-	46	7 0	53	-	5734
% Lights					-	-		91.5%			-	95.8%	100% 0%		-	97.2%
Single-Unit Trucks	0	34	0	34 -	0	-	29	1	0	30	-	2	0 0	2	-	66
% Single-Unit Trucks	0%				-	-	1.0%	1.7%	0%	1.0%	-	4.2%	0% 0%	3.6%	-	1.1%
Articulated Trucks	0		0	0 -	0	-	1	0	0	1	-	0	0 0	0	-	1
% Articulated Trucks	0%	0%		0% -	-	-	0%	0%	0%	0%	-	0%	0% 0%	0%	-	0%
Buses	0	24		24 -	0	-	19	0	0	19	-	0	0 0	0	-	43
% Buses	0%			0.8%	-	-	0.6%	0%	0%	0.6%	-	0%	0% 0%	0%	-	0.7%
Bicycles on Road	0	25	0	25 -	0	-	14	4	0	18	-	0	0 0	0	-	43
% Bicycles on Road	0%				-	-	0.5%	6.8%	0%	0.6%	-	0%	0% 0%	0%	-	0.7%
Pedestrians	-		-	- 1		107	-	-	-	-	50	-		-	5	_
% Pedestrians	-	-	-	- 50.0%		93.9%	_	-	-	-	86.2%	-			71.4%	
Bicycles on Crosswalk	-	-	-	- 1	-	7	-	-	-	-	8	-		-	2	

Leg	Southbound Wes		No access, Sidew	alk only	Cedar Hil	l Rd				Hopesmore	Dr							
Direction	Southbo	und				Westbound		Northbou	nd				Eastbound					
Time	R	Т	U	App	Ped*	App	Ped*	T	L	U	App	Ped*	R	L	U	App	Ped*	Int
% Bicycles on Crosswalk	-	-	-	- 5	50.0%	-	6.1%	-	-	-	-	13.8%	-	-	-	-	28.6%	_

^{*}Pedestrians and Bicycles on Crosswalk. L: Left, R: Right, T: Thru, U: U-Turn

Tue Oct 25, 2022

Full Length (7:30 AM-9:30 AM, 2 PM-6 PM) All Classes (Motorcycles, Lights, Single-Unit Trucks, Articulated Trucks, Buses, Pedestrians, Bicycles on Road, Bicycles on Crosswalk) All Movements

ID: 1012897, Location: 48.471678, -123.33486, Site

Code: TIN000511

[W] Hopesmore Dr

Total: 127

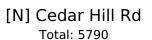


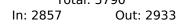
McElhanney

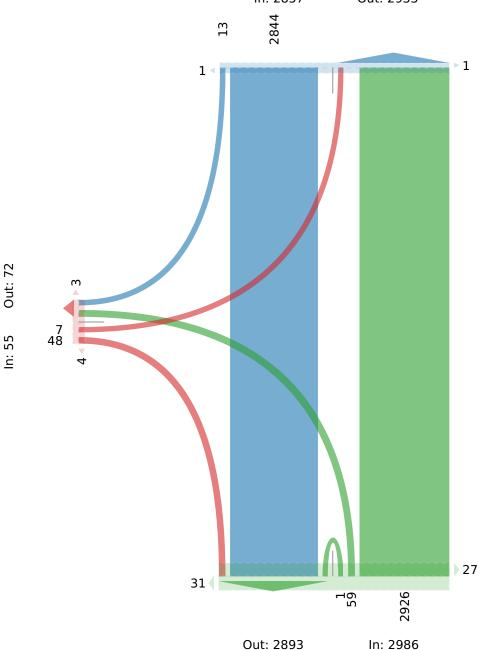
Provided by: McElhanney Kamloops 710 Laval Crescent, Kamloops, BC, V2C5P3, CA

54

9







Out: 2893 In: 2986 Total: 5879 [S] Cedar Hill Rd

Tue Oct 25, 2022 AM Peak (7:45 AM - 8:45 AM) All Classes (Motorcycles, Lights, Single-Unit Trucks, Articulated Trucks, Buses, Pedestrians, Bicycles on Road, Bicycles on Crosswalk) All Movements

ID: 1012897, Location: 48.471678, -123.33486,

Site Code: TIN000511



McElhanney

Provided by: McElhanney Kamloops 710 Laval Crescent, Kamloops, BC, V2C5P3, CA

Leg	Cedar I	Hill Rd				No access, Sidewalk	only	Cedar H	ill Rd				Hopesn	ore l	Or			
Direction	Southb	ound				Westbound		Northbo	und				Eastbou	ınd				
Time	R	T	U	App	Ped*	Арр	Ped*	T	L	U	Арр	Ped*	R	L	U	App	Ped*	Int
2022-10-25 7:45AM	0	167	0	167	0	0	5	76	3	0	79	3	1	0	0	1	0	24
8:00AM	0	163	0	163	0	0	3	76	1	0	77	2	4	0	0	4	0	24
8:15AM	1	157	0	158	0	0	14	79	1	0	80	5	2	0	0	2	0	24
8:30AM	0	165	0	165	0	0	4	96	3	0	99	1	3	0	0	3	0	26
Total	1	652	0	653	0	0	26	327	8	0	335	11	10	0	0	10	0	99
% Approach	0.2%	99.8%	0%	-	-	-	-	97.6%	2.4%	0%	-	-	100%	0%	0%	-	-	
% Total	0.1%	65.3%	0%	65.4%	-	0%	-	32.8%	0.8%	0%	33.6%	-	1.0%	0%	0%	1.0%	-	
PHF	0.250	0.977	-	0.979	-	-	-	0.855	0.583	-	0.847	-	0.625	-	-	0.625	-	0.92
Motorcycles	0	0	0	0	-	0	-	1	0	0	1	-	0	0	0	0	-	
% Motorcycles	0%	0%	0%	0%	-	-	-	0.3%	0%	0%	0.3%	-	0%	0%	0%	0%	-	0.19
Lights	1	623	0	624	-	0	-	308	7	0	315	-	10	0	0	10	-	94
% Lights	100%	95.6%	0%	95.6%	-	-	-	94.2%	87.5%	0%	94.0%	-	100%	0%	0%	100%	-	95.19
Single-Unit Trucks	0	8	0	8	-	0	-	12	0	0	12	-	0	0	0	0	-	2
% Single-Unit Trucks	0%	1.2%	0%	1.2%	-	-	-	3.7%	0%	0%	3.6%	-	0%	0%	0%	0%	-	2.09
Articulated Trucks	0	0	0	0	-	0	-	0	0	0	0	-	0	0	0	0	-	
% Articulated Trucks	0%	0%	0%	0%	-	-	-	0%	0%	0%	0%	-	0%	0%	0%	0%	-	09
Buses	0	6	0	6	-	0	-	4	0	0	4	-	0	0	0	0	-	1
% Buses	0%	0.9%	0%	0.9%	-	-	-	1.2%	0%	0%	1.2%	-	0%	0%	0%	0%	-	1.09
Bicycles on Road	0	15	0	15	-	0	-	2	1	0	3	-	0	0	0	0	-	1
% Bicycles on Road	0%	2.3%	0%	2.3%	-	-	-	0.6%	12.5%	0%	0.9%	-	0%	0%	0%	0%	-	1.89
Pedestrians	-	-	-	-	0	-	22	-	-	-	-	8	-	-	-	-	0	
% Pedestrians	-	-	-	-	-	-	84.6%	-	-	-	-	72.7%	-	-	-	-	-	
Bicycles on Crosswalk	-	-	-	-	0	-	4	-	-	-	-	3	-	-	-	-	0	
% Bicycles on Crosswalk	-	-	-	-	-	-	15.4%	-	-	-	-	27.3%	-	-	-	-	-	

^{*}Pedestrians and Bicycles on Crosswalk. L: Left, R: Right, T: Thru, U: U-Turn

Tue Oct 25, 2022 AM Peak (7:45 AM - 8:45 AM) All Classes (Motorcycles, Lights, Single-Unit Trucks, Articulated Trucks, Buses, Pedestrians, Bicycles on Road, Bicycles on Crosswalk) All Movements

ID: 1012897, Location: 48.471678, -123.33486, Site

Code: TIN000511

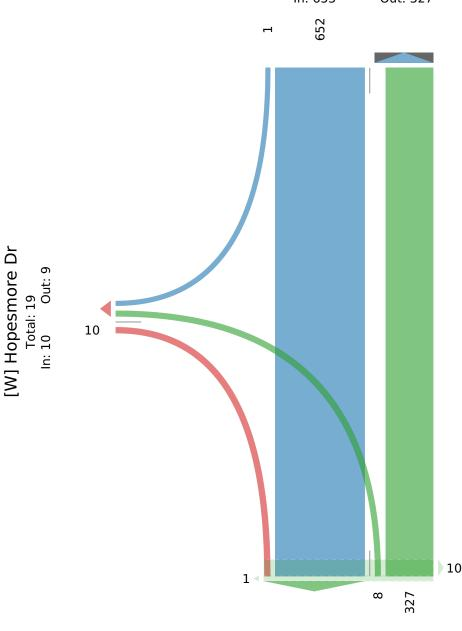


McElhanney

Provided by: McElhanney Kamloops 710 Laval Crescent, Kamloops, BC, V2C5P3, CA

[N] Cedar Hill Rd

Total: 980 In: 653 Out: 327



Out: 662 In: 335 Total: 997 [S] Cedar Hill Rd



[E] No access, Sidewalk only

Tue Oct 25, 2022 PM Peak (4:15 PM - 5:15 PM) - Overall Peak Hour All Classes (Motorcycles, Lights, Single-Unit Trucks, Articulated Trucks, Buses, Pedestrians, Bicycles on Road, Bicycles on Crosswalk) All Movements

ID: 1012897, Location: 48.471678, -123.33486,

Site Code: TIN000511



McElhanney

Provided by: McElhanney Kamloops 710 Laval Crescent, Kamloops, BC, V2C5P3, CA

Leg	Cedar 1	Hill Rd				No access, Side	walk only	Cedar H	ill Rd				Hopesm	ore Dr				
Direction	Southb	ound				Westbound		Northbo	und				Eastbou	nd				
Time	R	T	U	App	Ped*	App	Ped*	Т	L	U	Арр	Ped*	R	L	U	App	Ped*	Int
2022-10-25 4:15PM	0	145	0	145	0	0	2	148	4	0	152	0	2	1	0	3	0	300
4:30PM	1	144	0	145	0	0	2	155	4	1	160	3	3	0	0	3	0	308
4:45PM	1	108	0	109	0	0	3	155	5	0	160	2	1	0	0	1	0	270
5:00PM	2	105	0	107	0	0	4	155	3	0	158	1	2	1	0	3	0	268
Total	4	502	0	506	0	0	11	613	16	1	630	6	8	2	0	10	0	1146
% Approach	0.8%	99.2%	0%	-	-	-	-	97.3%	2.5%	0.2%	-	-	80.0%	20.0%	0%	-	-	-
% Total	0.3%	43.8%	0%	44.2%	-	0%	-	53.5%	1.4%	0.1%	55.0%	-	0.7%	0.2%	0%	0.9%	-	-
PHF	0.500	0.864	-	0.871	-	_	-	0.989	0.700	0.250	0.981	-	0.667	0.500	-	0.833	-	0.931
Motorcycles	0	2	0	2	-	0	-	1	0	0	1	-	0	0	0	0	-	3
% Motorcycles	0%	0.4%	0%	0.4%	-	-	-	0.2%	0%	0%	0.2%	-	0%	0%	0%	0%	-	0.3%
Lights	4	492	0	496	-	0	-	603	14	1	618	-	8	2	0	10	-	1124
% Lights	100%	98.0%	0%	98.0%	-	_	-	98.4%	87.5%	100%	98.1%	-	100%	100%	0%	100%	-	98.1%
Single-Unit Trucks	0	3	0	3	-	0	-	3	0	0	3	-	0	0	0	0	-	6
% Single-Unit Trucks	0%	0.6%	0%	0.6%	-	-	-	0.5%	0%	0%	0.5%	-	0%	0%	0%	0%	-	0.5%
Articulated Trucks	0	0	0	0	-	0	-	0	0	0	0	-	0	0	0	0	-	0
% Articulated Trucks	0%	0%	0%	0%	-	-	-	0%	0%	0%	0%	-	0%	0%	0%	0%	-	0%
Buses	0	4	0	4	-	0	-	2	0	0	2	-	0	0	0	0	-	6
% Buses	0%	0.8%	0%	0.8%	-	-	-	0.3%	0%	0%	0.3%	-	0%	0%	0%	0%	-	0.5%
Bicycles on Road	0	1	0	1	-	0	-	4	2	0	6	-	0	0	0	0	-	7
% Bicycles on Road	0%	0.2%	0%	0.2%	-	-	-	0.7%	12.5%	0%	1.0%	-	0%	0%	0%	0%	-	0.6%
Pedestrians	-	-	-	-	0	-	11	-	-	-	-	5	-	-	-	-	0	
% Pedestrians	-	-	-	-	-	-	100%	-	-	-	-	83.3%	-	-	-	-	-	-
Bicycles on Crosswalk	-	-	-	-	0	-	0	-	-	-	-	1	-	-	-	-	0	
% Bicycles on Crosswalk	-	-	-	-	-	-	0%	-	-	-	-	16.7%	-		-	-	-	-

^{*}Pedestrians and Bicycles on Crosswalk. L: Left, R: Right, T: Thru, U: U-Turn

Tue Oct 25, 2022

PM Peak (4:15 PM - 5:15 PM) - Overall Peak Hour All Classes (Motorcycles, Lights, Single-Unit Trucks, Articulated Trucks, Buses, Pedestrians, Bicycles on Road, Bicycles on Crosswalk) All Movements

ID: 1012897, Location: 48.471678, -123.33486, Site

Code: TIN000511



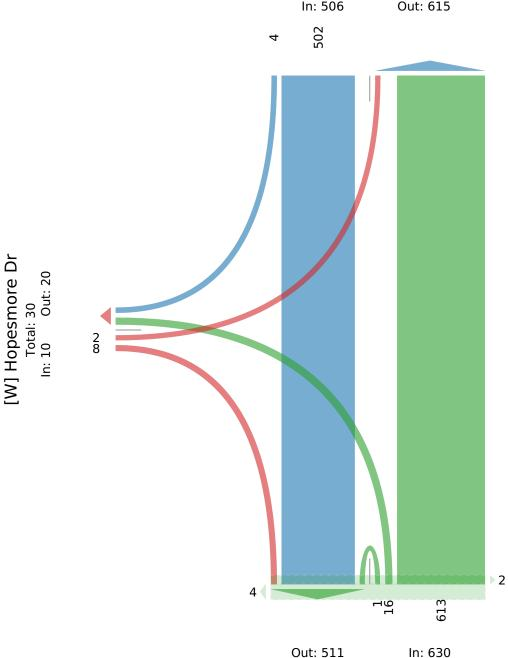
McElhanney

Provided by: McElhanney Kamloops 710 Laval Crescent, Kamloops, BC, V2C5P3, CA

[N] Cedar Hill Rd

Total: 1121

In: 506 Out: 615



Total: 1141 [S] Cedar Hill Rd



[E] No access, Sidewalk only